



We're gearing up for the big event of our year, **Monster Energy British Grand Prix MotoGP™** which will be held from **04–06 August**, we would like to thank you in advance for your co-operation over the weekend. We've detailed in this leaflet the local traffic systems, parking restrictions and access information and we hope this will enable you to plan any journeys you may need to make during the event and minimise disruption to you and your family.

	THURSDAY 3 AUG	FRIDAY 4 AUG	SATURDAY 5 AUG	SUNDAY 6 AUG
Heavy traffic in the locality	•	•	•	•
ONE WAY DADFORD ROAD – CIRCUIT (A-B on map) AM – towards circuit			AM ONLY	AM ONLY
ONE WAY Double roundabouts (Whittlebury Road) to Whittlewood bridge Northbound (C-D on map). PM - away from circuit				PM ONLY
A43 SILVERSTONE NORTHBOUND OFF-SLIP Closed PM				PM ONLY
ONE WAY Dadford Road Southbound (Buckingham direction) from South entrance/West 10 roundabout to Dadford village.				PM ONLY

Detailed traffic information is shown on the last page of this leaflet.



ACCESS FOR RESIDENTS

- → Residents labels included with this leaflet should be displayed in cars and viewable to our traffic stewards.
- → Our stewards will not be allowed to provide access across closed roads unless it is safe to do so, so please bear with them during busy periods.
- → It will not guarantee "right of access" and you should still comply with directions and temporary road signs, especially one-way systems.
- Residents labels do NOT allow parking in any areas where coned restrictions are in force during the event period.
- Cars parked in areas with temporary coned parking restrictions can receive penalty notices, the label does not override these regulations.

SILVERSTONE & WHITTLEBURY VILLAGE RESIDENTS

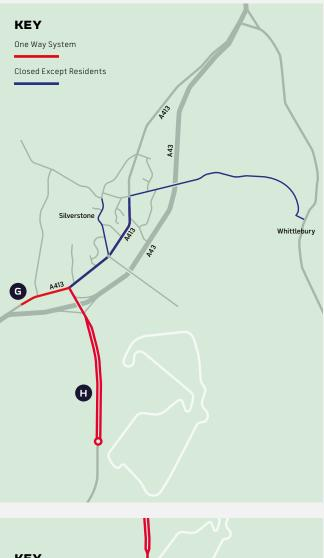
- Road closures will be put in place shown in blue, with taxis and event traffic exempt, directed to car parks via signage and stewards.
- Residents will be allowed access through*. However, at busy times it is advisable to consider alternative routes where possible.

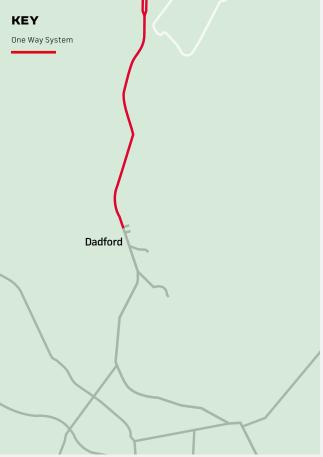
*High Street, Silverstone will not be accessible from A413 (opposite Winterhills). Residents will need to access via The White Horse Pub/Crofts Stores end.

- One-way systems will be in place:
 G-H inbound AM.
- → When one-way systems are in force residents will need to follow the flow of traffic.
- → A43 Silverstone off-slip northbound (G) closed PM only.
- → Local footpaths and bridleways around the circuit will be closed on Saturday and Sunday. However, residents will be allowed access. Please be aware that these public rights of way pass through areas that will be busy during the event.

DADFORD VILLAGE RESIDENTS

- → Access for Dadford residents will always be allowed during the event.
- Please display the Residents Label to assist our traffic stewards.
- Dadford village residents are advised to enter and leave the village via Stowe.
- Dadford Road will be one-way southbound (Buckingham direction) from South entrance/ West 10 roundabout to north of Dadford village on Sunday.





PARKING & CONED RESTRICTIONS

- → Parking within the coned area with a residents label will not stop you from being issued with a penalty notice.
- → A vehicle is not to stop in the indicated area to allow a constant flow of traffic.
- → You can receive a penalty notice and fine for parking in the restricted area.
- Any areas between two cones in sightline are within the restriction area, there is no maximum distance.
- Please avoid parking in locations that would cause an obstruction to either passing traffic or emergency services vehicles.

ADDITIONAL NOTES FOR SILVERSTONE VILLAGE RESIDENTS

- → For limited periods when vehicles are exiting the events, access to the village from the miniroundabout at the top of the A43 sliproad is restricted. Please show your residents label and speak with our traffic stewards to request access.
- Pedestrian movements from Silverstone Village to Silverstone Circuit should be via Winterhills to avoid congestion at the teardrop roundabout (south side of A43 bridge).

PROBLEMS

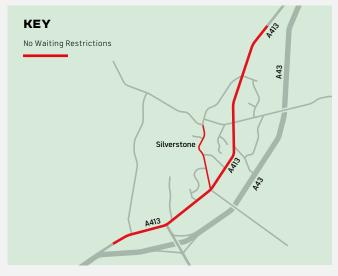
If you experience a traffic related problem during the event, please immediately telephone the Silverstone Event Control on **01327 320310** which will be manned over the course of the event.

LIVE UPDATED TRAFFIC ADVICE & INFORMATION

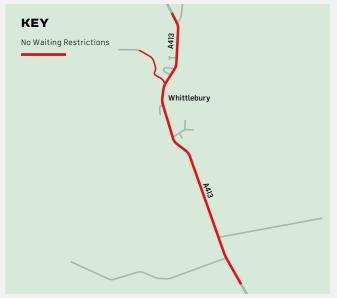
During the event, please view the Silverstone website at **www.silverstone.co.uk/residents** or receive live updates via Radio Silverstone on 87.7 FM and the Silverstone Twitter feed at **@SilverstoneUK**

Thank you in anticipation for your ongoing support and if you have any questions or feedback please send to us at **Residents@Silverstone.co.uk**

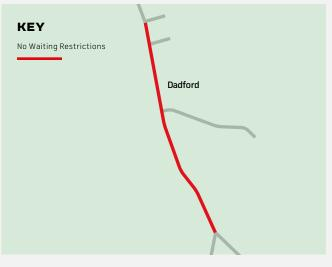
SILVERSTONE VILLAGE



WHITTLEBURY VILLAGE



DADFORD VILLAGE



DAY	ТІМЕ	TRAFFIC MANAGEMENT SYSTEM
Thursday	All Day	No systems in force. Heavier traffic than usual due to campsite arrivals and circuit open from 11am for fan activities. Gates open for 2 Wheels for Life Day of Champions.
Friday	All Day	No systems in force. Heavier traffic than usual due to campsite arrivals and circuit open from 11am for fan activities. Gates open for 2 Wheels for Life Day of Champions.
Saturday	06.00 – 13.00 approx	Dadford Road one way from A43 Northbound exit slip road (Hazelborough Woods) to South Entrance/West 10 roundabout
Sunday	06.00 - 13.00 approx	One way southbound (Buckingham direction) for dual carriageway section of Dadford Road to the South entrance/West 10 roundabout.
	13.00 – 22.00 approx	Section from double roundabouts (Whittlebury Road) in Silverstone village to Whittlewood bridge one way Northbound (Towcester direction). Dadford Road one way southbound (Buckingham direction) from South entrance/West 10 roundabout to Dadford village. A43 Silverstone Northbound off-slip closed.
Monday	All Day	No systems in force. Heavier traffic than usual due to campsite departures.